#### 2. U. T. Austin: Approval of the Campus and Medical School Master Plan

#### RECOMMENDATION

The Chancellor concurs in the recommendation of the Executive Vice Chancellor for Academic Affairs, the Executive Vice Chancellor for Business Affairs, and President Powers that the U. T. System Board of Regents approve the 2012 Campus and Medical School Master Plan for U. T. Austin.

President Powers and Mr. Lawrence Speck, Professor in the School of Architecture, will present the Campus Master Plan that will focus on expanding the medical school as well as planned interventions that align the physical growth of the campus with U. T. Austin's academic/strategic plan. The presentation is set forth on the following pages.

#### BACKGROUND INFORMATION

For some time, U. T. Austin has held a prominent position among national and international universities. Achieving and sustaining this level of excellence comes through thoughtful planning, dedicated implementation, and a keen focus on the timeless mission of the university. The Campus Master Plan establishes the physical framework for sustaining a leadership role among the nation's preeminent public research universities.

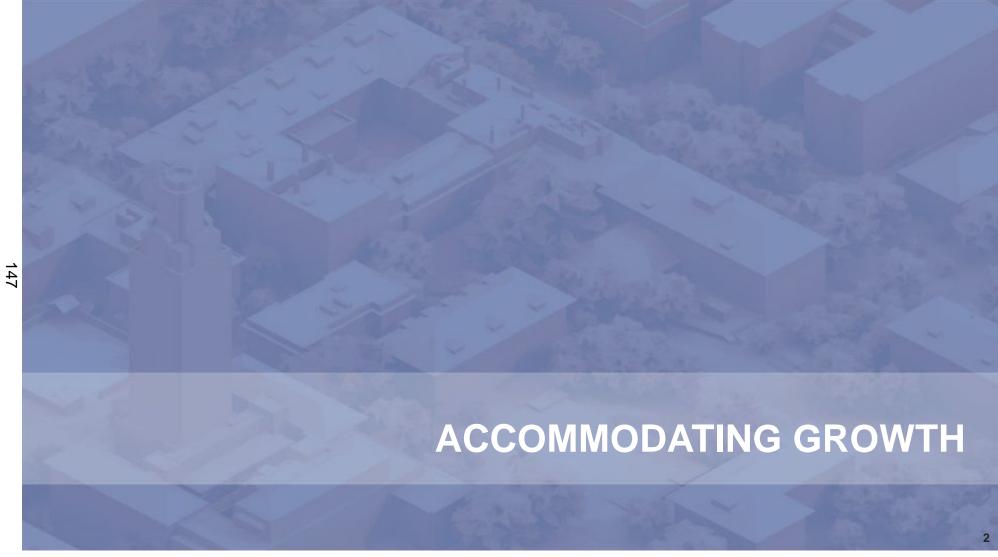
The scope of this plan is limited to the main campus of U. T. Austin and the plan lays out a framework that will shape how to invest intelligently, and with consistency, when opportunities arise. With this plan as a guide, U. T. Austin is in position to accommodate growth and enhance the existing campus, as well as extend, if needed, the outstanding utility and facilities infrastructure to new academic and research ventures. U. T. Austin is poised to engage with businesses and neighborhoods surrounding the campus on issues of housing and social environments that support academic achievement. U. T. Austin is also in a position to revitalize the Waller Creek/San Jacinto Boulevard corridor as a place that knits together the core campus to the west with the central campus to the east while serving a greater role in improving mobility on campus.

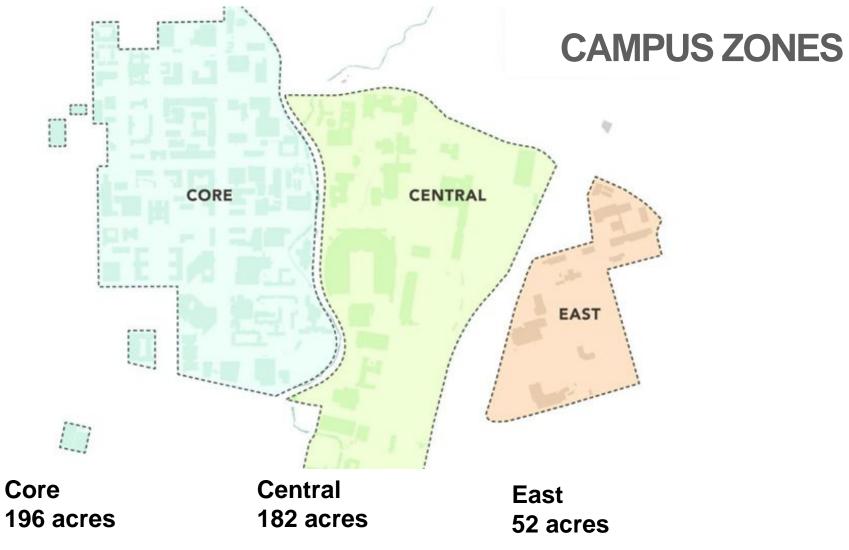
U. T. Austin's Campus Master Plan was last updated on February 10, 2000.

# THE UNIVERSITY OF TEXAS AT AUSTIN CAMPUS MASTER PLAN

Board of Regents' Meeting Academic Affairs Committee May 2013





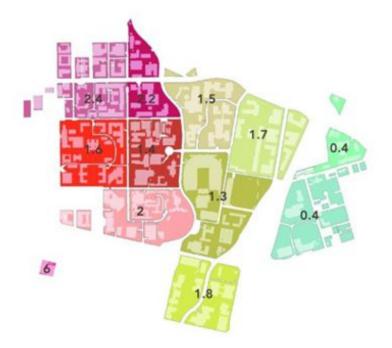


#### **EXISTING FAR\* BY ZONE**



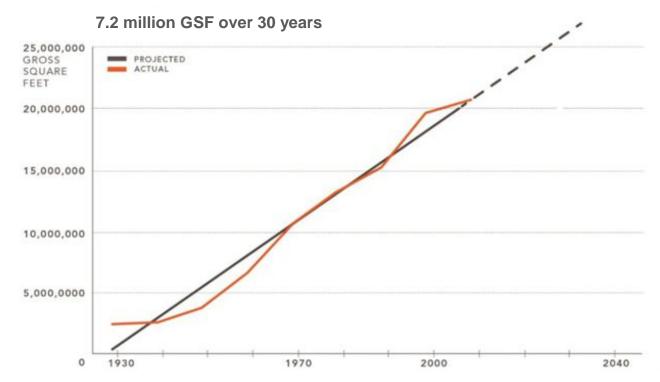
FAR = Floor Area Ratio, a measure of building density

#### PROPOSED FAR BY ZONE



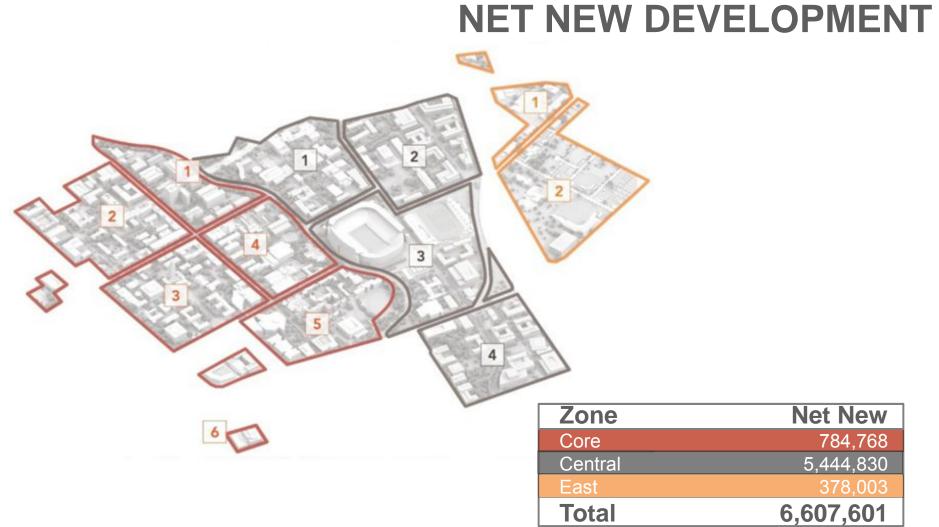
## **PROJECTING POTENTIAL GROWTH**

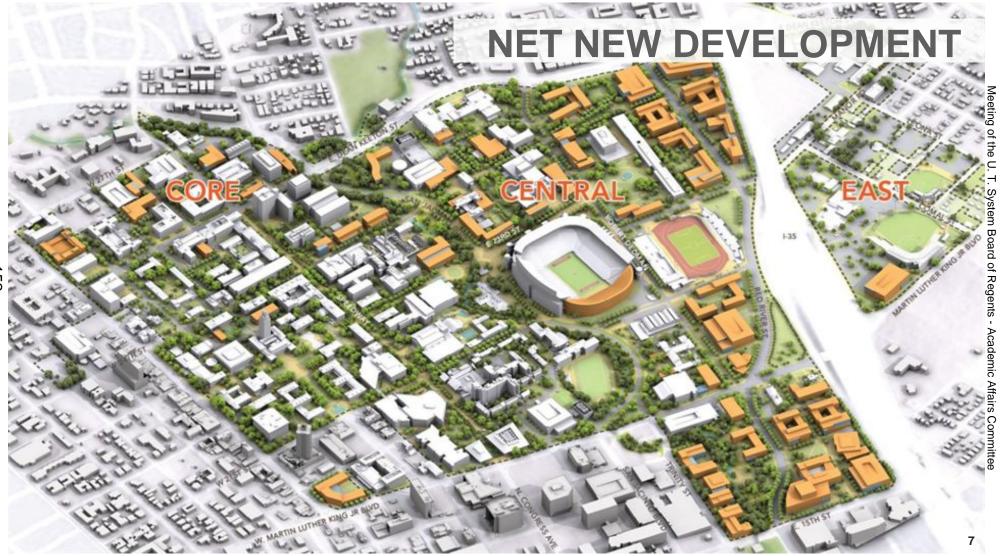
#### MAIN CAMPUS CONSTRUCTION TRENDS:



Increased density in the central campus could accommodate about 50% of potential growth

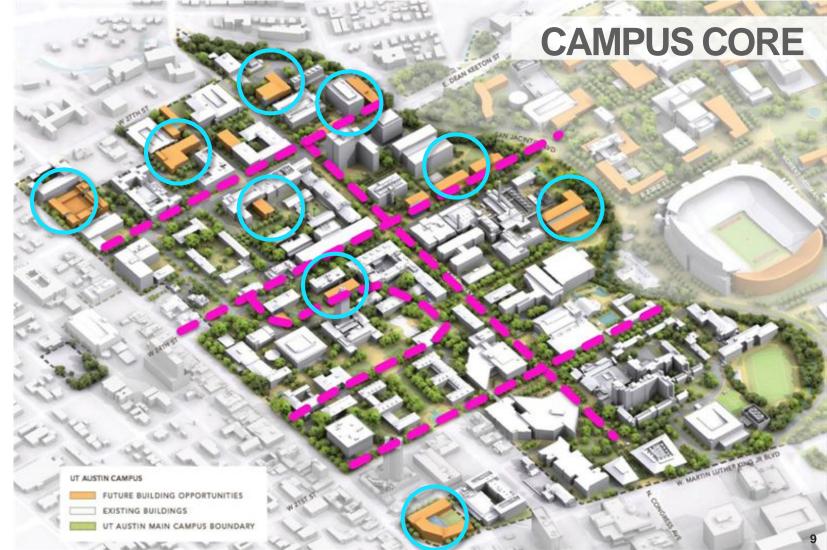
150





8

## REVITALIZING THE CORE AND ENHANCING THE CENTRAL CAMPUS



## WEST 21st STREET **Existing Condition** Removing parking and reducing driving lanes will create a better streetscape **Proposed Street Section Design** Parking removed Two 12' drive lanes Street trees with bioswale added for shade and stormwater management Cycle track added and sidewalk width increased Existing utilities remain under sidewalk and cycle track 155 **6**0 10 **Proposed Street Section**

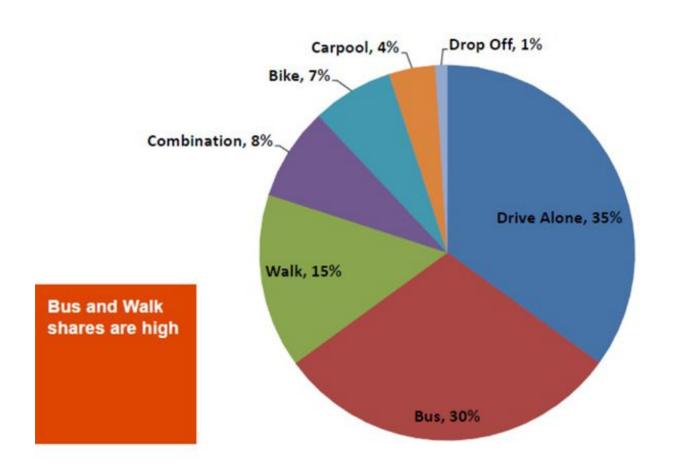




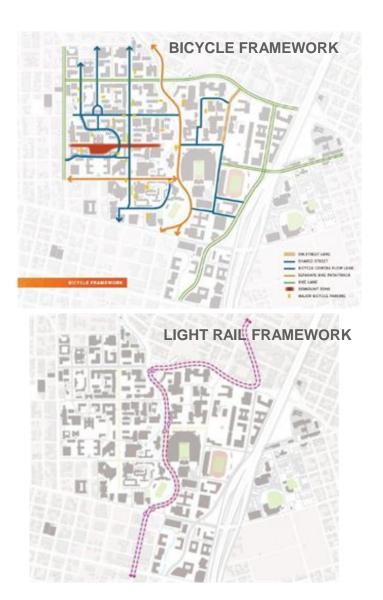


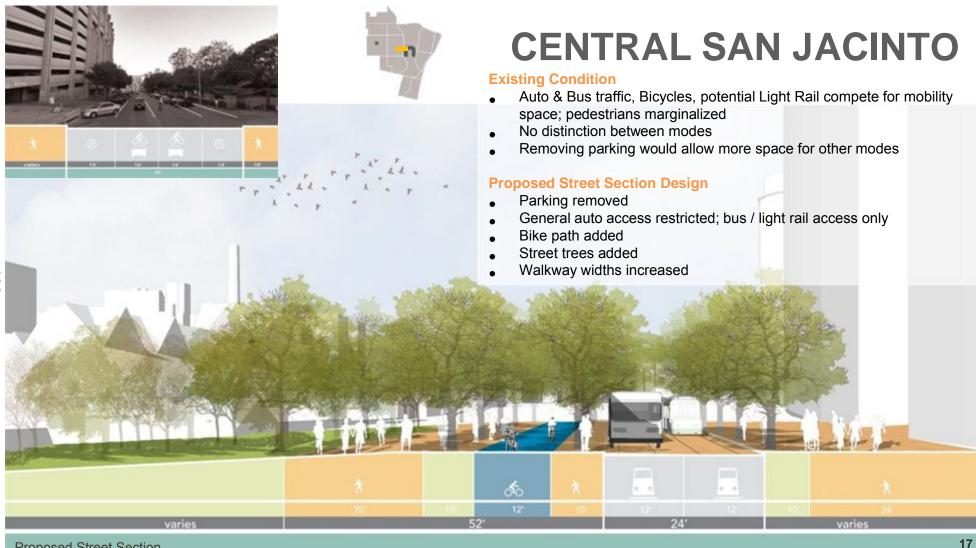


### **Commuting Mode Split**





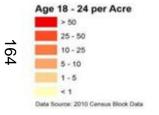




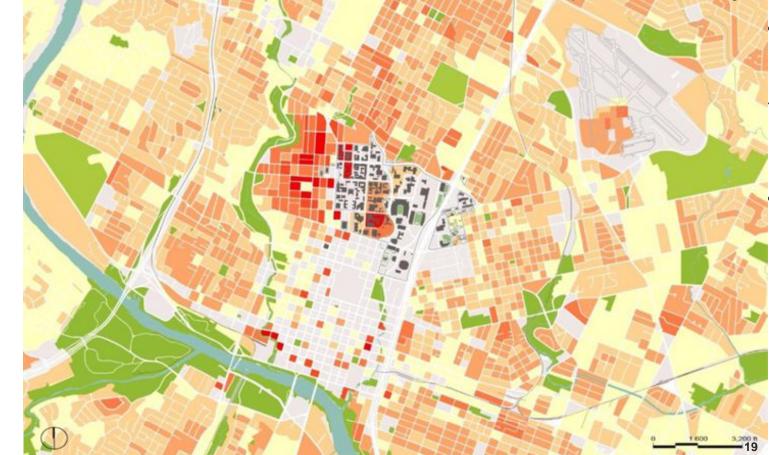
**Proposed Street Section** 

# ATTRACTION AND RETENTION OF BEST FACULTY AND STUDENTS

## INTEGRATING ACADEMIC AND RESIDENTIAL LIFE Student Population Density



The highest concentration of students is in the West University Neighborhood



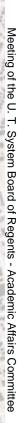


# **FUTURE FOCUS**

- Academic Plan Coordination
- Landscape Master Plan and Design Guidelines
- East Campus Plan
- 166
- Student and Residential Life Plan
- Athletics Master Plan
- City Coordination

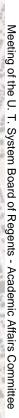


# UT AUSTIN MEDICAL DISTRICT MASTER PLAN





## EXISTING





## PROPOSED



## **EXISTING CAMPUS**



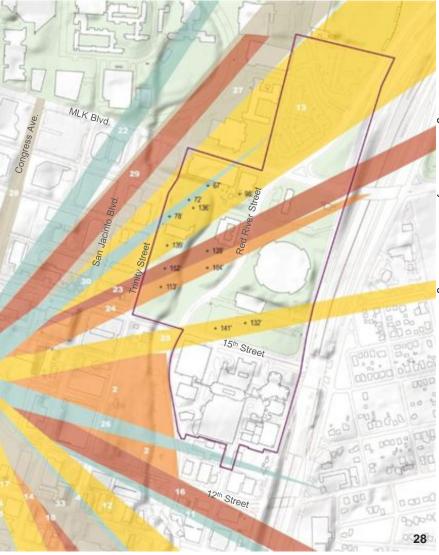


# Meeting of the U. T. System Board of Regents - Academic Affairs Committee

# CAPITOL VIEW CORRIDORS

Five capitol view corridors impact the UT Medical District site, including: 13, 30, 23, 24, 25

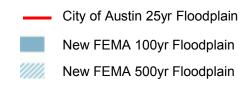
0

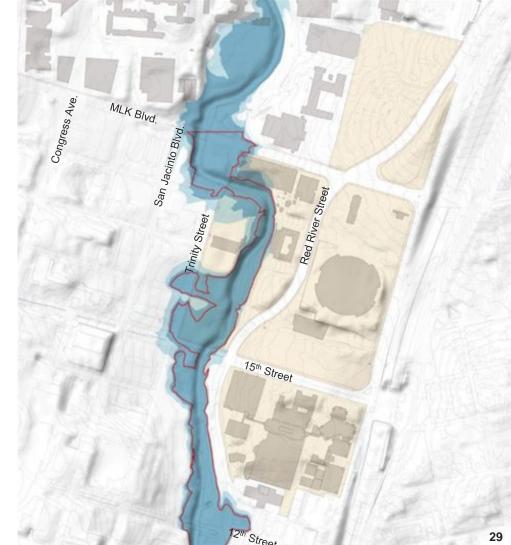




## **FEMA COMPARISON**

- FEMA floodplains: 100-year between 493' at 15th Street and 502' at Trinity Street and 500-year between 496' at 15th Street and 504' at Trinity Street based on existing development conditions
- FEMA floodplain based on latest flood studies from City of Austin and are more extensive than published FEMA map (elevation has not changed, but extent now appears to be based on city 2003 topo data)

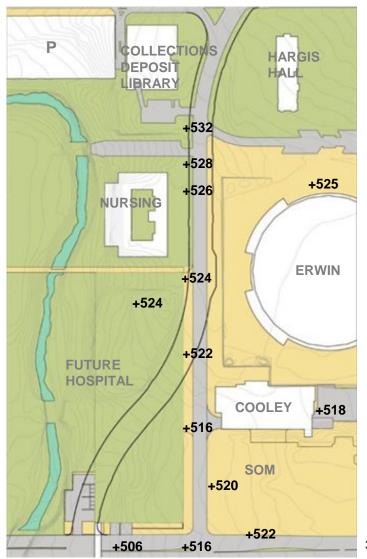




# Meeting of the U. T. System Board of Regents - Academic Affairs Committee

# **RED RIVER RE-ALIGNMENT**

Key spot grades along Red River's Right-of-Way show no major challenges for vehicular or pedestrian access



# **BUILDING REMOVAL TIMELINE**

#### **Permanent Use**

- **1**. Historic buildings from the 19<sup>th</sup> century: John R. Hargis Hall and Arno Nowotny Building
- 2. Trinity Garage
- **3**. 15<sup>th</sup> Street Parking Garage
- 4. Plant Operations

#### Long Term Use

5. Nursing School 6. Clinical Education Center 7. CEC (Campus Environmental Center) Parking Garage

#### Middle Term Use

8. Erwin Center 9. Denton A. Cooley Pavilion 10. Collections Deposit Library 11. Cyberknife

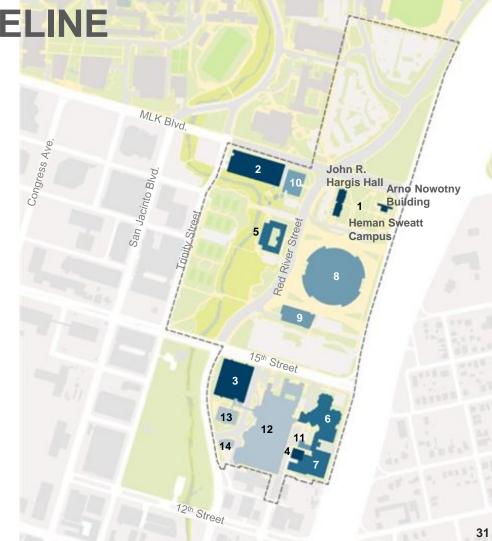
#### Short Term Use

12. UMCB (University Medical Center Brackenridge) 13. Blackstock Family Health Center 14. Hospital Heliport



#### Permanent Use

Long Term Use (16+ years) Middle Term Use (6-15 years) Short Term Use (1-5 years)



## **POTENTIAL SITES**

- 7 building sites for short-term and long-term use
- Total available developable site area is 47.6 acres

Site	Acreage of Available Sites
1	2.69
2	2.22
3	4.24
4	1.04
5	7.56
6	1.29
7	11.68
8	11.3
9	3.1



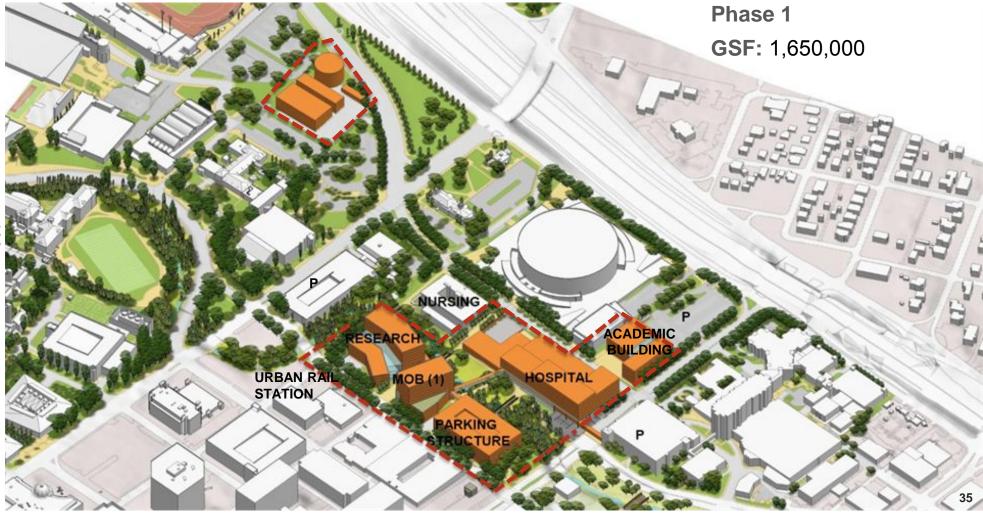




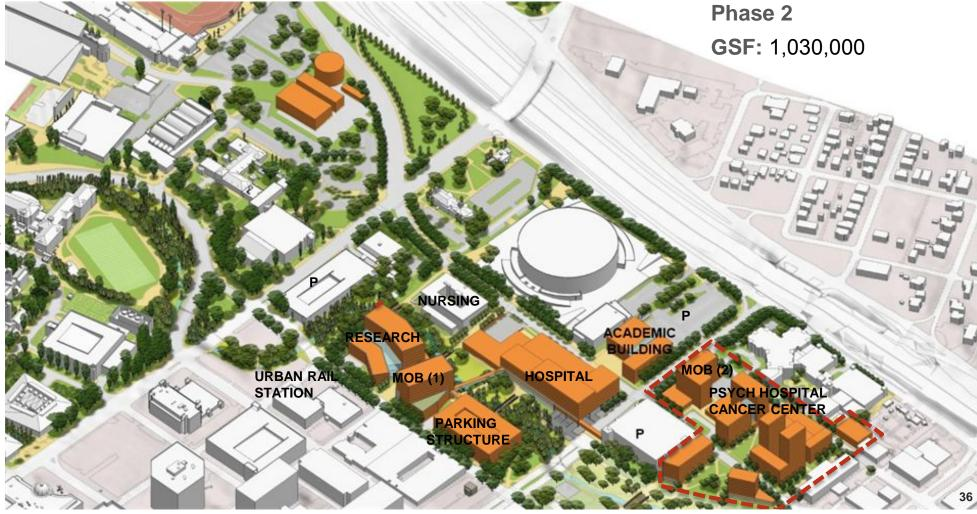








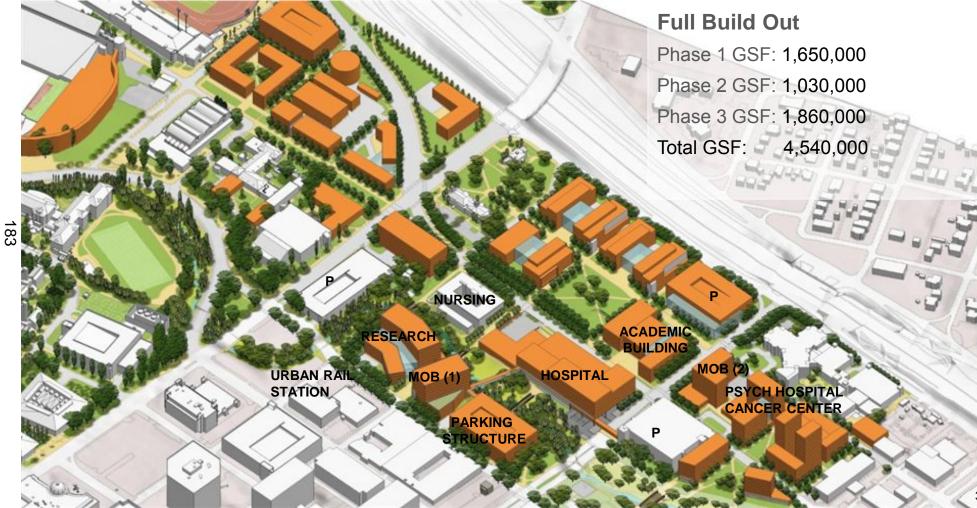








#### **FULL BUILDOUT**



#### **PROPOSED:** District Core



#### **PROPOSED:** District Core



### **PROPOSED:** Toward the City Capitol



## **PROPOSED:** Toward the City Capitol

